

Notice to Mariners

Moray West Construction Buoyage Repair & Deployment Campaign – February 2024

Moray West Offshore Wind Farm

Issue date	23 February 2024
Version	01
Activity	Wave Rider Buoy Deployment Campaign

Revision History

Version	Issue Date	Status	Updates
01	23 February 2024	Final	First Issue



1. Introduction

This notice to mariners is to inform that Moray Offshore Windfarm (West) Limited (Moray West) will be deploying 1 additional wave rider buoy, MW8, from 28 February 2024.

The Moray West wind farm site is located on the Smith Bank in the Outer Moray Firth, approximately 22.5km from the Caithness coastline, as shown in Figure 1.

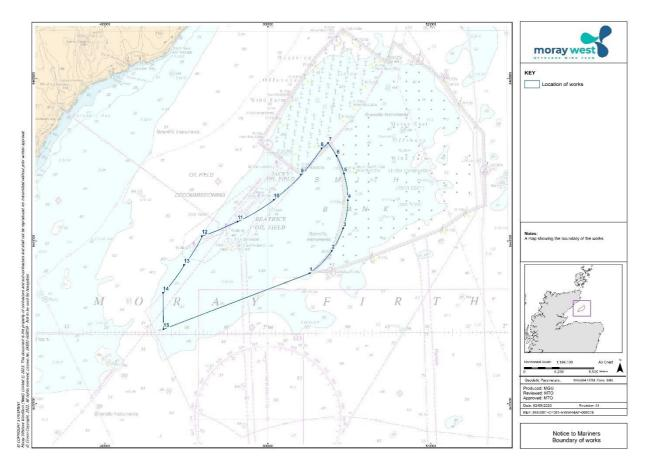
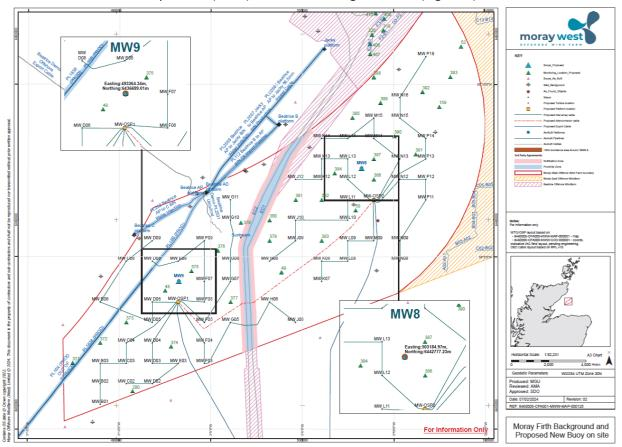


Figure 1. Moray West Wind Farm Site





The additional wave rider buoy location (MW8) is shown in the figure below (Figure 2).

Figure 2. Moray West wind farm site – Location of the works

The deployment is forecasted to start and be completed on 28 February 2024. The exact duration and completion date will depend on the weather and progress of the works.



2. Wave Rider Buoy Deployment

The scope of work includes deployment of 1 wave rider buoy, MW8. Coordinates of the proposed location are shown in Table 1 below.

	Construction Buoyage Positions and Specifications							
Buoy ID		Location WGS84				Location WGS84 UTM30N		Light and Top Mark
	ID	Latitude (DD.ddd)	Longitude (DD.ddd)	Latitude (DD MM.mmm)	Longitude (DD MM.mmm)	Easting (m)	Northing (m)	Specification
Wave Rider	MW8	58° 07.580' N	02° 56.756' W	58.12633847	-2.945926606	503184.97	6442777.23	 Yellow round shaped buoy Exhibiting a FL (5) Y 20s light character

Table 1. Coordinates of proposed works

Please be aware that the mooring of the wave rider buoy includes a 30m black rubber cord that will be floating alongside them. An example of the mooring and a wave rider buoy deployed are shown in figures 3 & 4 below.




Figure 3. Example – Wave rider buoy mooring.





Figure 4. Example – Wave rider buoy deployed.

3. General Safety Advice

Please be aware that there is a 100m safety zone around wave rider buoy MW8 due to the 30m floating mooring cord.

4. Vessel Information

Wave Rider Buoy Deployment will be carried out by the vessel Waterfall.

Vessel Name	Waterfall
MMSI Number	235071392
Operating Company	Moray First Marine
Vessel Call Sign	2CBT4
Vessel Mobile Phone Number	Bridge: bill@moraymarine.com Mobile: 07775802963
Vessel Email Address	bill@moraymarine.com

Table 2. Waterfall General Information





Figure 5. Waterfall



5. Developer Contacts Details

Enquiries regarding the contents of this Notice to Mariners should be directed to Moray West team (contact details below).

For fisheries related matters, please contact the Fisheries Manager or Moray West Company Fisheries Liaison Officer Project Development Associate, using the contact details provided below:

Technical Planning

Magnus Currie (Senior Construction Services Package Manager) Address: 144 Morrison St., Edinburgh, EH3 8EX Email : <u>magnus.currie@oceanwinds.com</u> Tel: +44 (0) 7469 149 182

Consenting

Moray West Development Team Address: 144 Morrison St., Edinburgh, EH3 8EX Email: <u>development@moraywest.com</u> Tel: +44 (0) 131 556 7602

Health, Safety and Other Matters

Richard Pargeter (Head of HSSE) Address: 144 Morrison St., Edinburgh, EH3 8EX Email: <u>richard.pargeter@oceanwinds.com</u> Tel: +44 (0) 1315 567602

Fishing Enquiries

Iain McMyn (Fishery Manager) Address: 144 Morrison St., Edinburgh, EH3 8EX Email: <u>Iain.McMyn@oceanwinds.com</u> Tel: +44 (0) 7780 191088

Alex Winrow-Giffin, Brown and May Marine (Company Fisheries Liaison Officer) Email: <u>alex@brownmay.com</u> Tel: +44 (0) 7760 160039

Moray West Marine Coordination

Marine Coordination	Contact
Marine Coordinator – 24hrs	+44 (0) 7774 663504 mcc@moraywest.com
Call sign – Moray West Traffic	VTS CH16 & CH87