

MORAY WEST	Issue Date	27/11/2023
WEEKLY NOTICE OF OPERATIONS	Ref: WNoO 0043	Rev: 00

### Work Planned for the Period 27<sup>th</sup> November to 3<sup>rd</sup> December 2023

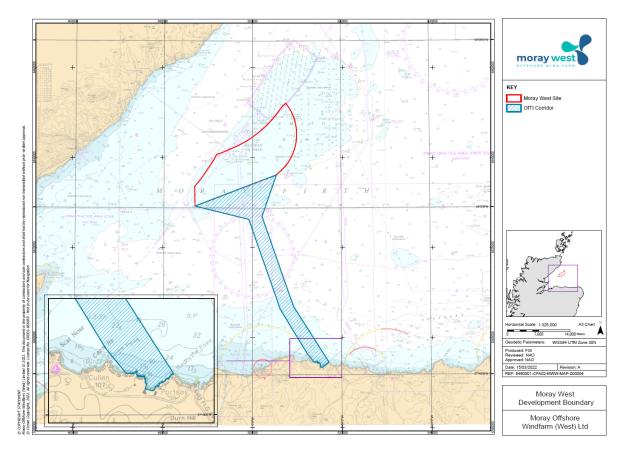
Construction work for Moray West Offshore Wind Farm commenced on the 6<sup>th</sup> February 2023.

The key aim of the Weekly Notice of Operations is to give a global view of activities and vessels involved. Questions regarding the operations will be welcome preferably well in advance of each construction activity.

Moray West is developing the Moray West Offshore Wind Farm in the Moray Firth. The Moray West Site covers an area of approximately 225 km<sup>2</sup> on the Smith Bank in the Outer Moray Firth approximately 22 km from the Caithness coastline. The development will consist of 60 offshore wind turbines (WTGs) (with a total capacity of approximately 882 MW) and two Offshore Substation Platforms (OSPs) with associated subsea WTG inter-array cables and an OSP interconnector cable. The generated power will be transmitted to the grid via two subsea export cable circuits that will come ashore at Sandend Bay, which is located on the Aberdeenshire coast at Broad Craig near Sandend Bay, approximately 65 km south of the Moray West Site. There are two underground cable circuits currently under construction from the landfall at Broad Craig to Whitehillock near Keith in Moray where the Moray West onshore substation is under construction. There are also further underground cables being installed between Whitehillock substation and the existing Scottish Hydro Electric Transmission Blackhillock substation. The Moray West offshore development boundary is shown in black on Figure 1 below. Details of location of work activities within this area will be provided as work progresses.



MORAY WEST	Issue Date	27/11/2023
WEEKLY NOTICE OF OPERATIONS	Ref: WNoO 0043	Rev: 00



#### Figure 1 - Moray West Offshore Development Boundary

It is currently anticipated that weather permitting offshore construction works will be carried out yearround and on a continuous basis (i.e., 24 hours working, seven days a week) unless notified otherwise. Moray West Marine Coordination Centre in Fraserburgh is manned 24 hours, 7 days per week.

The current construction works are as follows:

•



MORAY WEST	Issue Date	27/11/2023
WEEKLY NOTICE OF OPERATIONS	Ref: WNoO 0043	Rev: 00

#### 1. Contact Details for Marine Coordination

The following contact can provide more information if required. Please note that specific queries can also be addressed to the relevant vessel or shore-based representative.

Duty MC (24/7) +44 (0) 7774663504	
Emergency Contact (24/7)	+44 (0) 8001488832
Marine Coordinator Email	MCC@moraywest.com
Address	Shore Street, Fraserburgh, AB43 9BR

Table 1: Contact details Marine Coordination

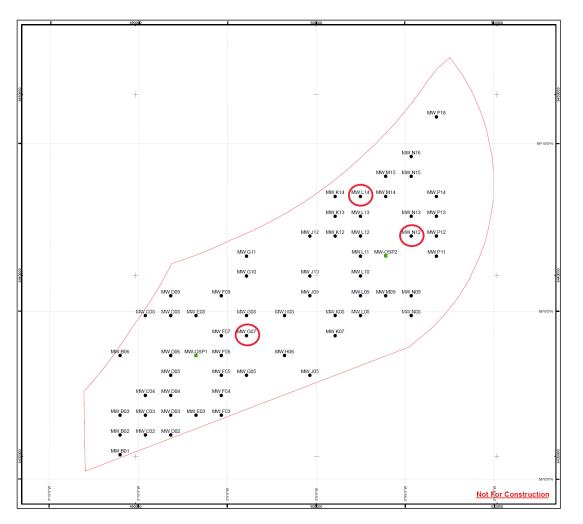
#### 2. Ongoing Works

#### 2.1 Monopile Installation Activities

Scope of works involves installation of Monopiles. This week's activity involves completion of monopiles N12 (Hammer), L14 (Hammer) and G07 (Vibro). The vessel is in Invergordon to load out pile N12 and will be standing by waiting for weather window hopefully approximately Friday 01/12/23. Installation locations per attached sketch:



MORAY WEST	Issue Date	27/11/2023
WEEKLY NOTICE OF OPERATIONS	Ref: WNoO 0043	Rev: 00



#### Figure 2 – Monopile Installation w/c 27/11/23

Monopiles will be installed through pre-installed scour pads and driven to depth using impact hammer. Following successful installation of Monopiles, a temporary navigation light structure will be installed on the top of each monopile. Vessel being utilised is Bokalift 2 details as follows:



MORAY WEST	Issue Date	27/11/2023
WEEKLY NOTICE OF OPERATIONS	Ref: WNoO 0043	Rev: 00

Boskalis Bokalift 2	Heavy Lift Vessel Monopile Installation TP Installation J tube cage Installation OSP Topsides installation	Boskalis	Call Sign: 5BMC5 Captain Office: +31 78808 0347 Bridge: +31 78808 0325 Mobile: +881 677 116 872 Fleet Manager: T +31 78 69 69 169 M +31 62 21 42 310 E-mail: bokalift2-bridge@boskalis.com bokalift2-captain@boskalis.com

Table 2 : Bokalift 2 details

Installation	Status: <mark>Green</mark> – Comple	te Light Blue – Ongoing	<mark>Red</mark> – Not Installed
Asset ID	Monopile Installed	TP Installed	WTG/Topside Installed
MW-B01			
MW-B02			
MW-B03			
MW-B06			
MW–C02			
MW-C03			
MW-C04			
MW-C08			
MW-D02			
MW-D03			
MW-D04			
MW-D05			
MW-D06			
MW-D08			
MW-D09			
MW-E03			
MW-E06 (OSP1)			
MW-E08			
MW-F03			



MORAY WEST	Issue Date	27/11/2023
WEEKLY NOTICE OF OPERATIONS	Ref: WNoO 0043	Rev: 00

MW-F04		
MW-F05		
MW-F06		
MW-F07		
MW-F09		
MW-G05		
MW-G07		
MW-G08		
MW-G10		
MW-G11		
MW-H06		
MW-H08		
MW-J05		
MW-J09		
MW-J10		
MW-J12		
MW-K07		
MW-K08		
MW-K12		
MW-K13		
MW-K14		
MW-L08		
MW-L09		
MW-L10		
MW-L11		
MW-L12		
MW-L13		
MW-L14		
MW-M09		
MW-M11 (OSP2)		
MW-M14		
MW-M15		
MW-N08		
MW-N09		
MW-N12		
MW-N13		
MW-N15		
MW-N16		
MW-P11		

Page **6** of **26** 



MORAY WEST	Issue Date	27/11/2023
WEEKLY NOTICE OF OPERATIONS	Ref: WNoO 0043	Rev: 00

MW-P12		
MW-P13		
MW-P14		
MW-P18		

Table 3: Installation Status

#### 2.2 OEC Installation works – Nexans Skagerrak & Nexans Aurora vessels

Nexans Skagerrak vessel completed cable pull in at landfall, offshore repair joint, cable lay and wet store last week. Trenching operations on OEC-1 and OEC-2 commenced last week and will continue until mid-January.

Scope for Nexans Skagerrak vessel includes OEC-2 cable pull in at landfall, cable lay, repair joint, cable wet storage outside OSP2 exclusion zone and cable trenching works on OEC -2 and OEC-1. Duration for these works is expected to be approximately 3 months.

	OEC-2 We	t Storage location	
Object	Easting (m)	Northing (m)	Depth (m)
OEC2 cable end	504065.49	6439851.58	39.6(LAT)

#### Table 4: OEC-2 wet storage location

Nexans Aurora vessel left site last week after all works were completed for OEC-1. Scope for Nexans Aurora vessel includes OEC-1 cable pull in at landfall, cable lay and cable wet storage outside OSP1 exclusion zone. Nexans Aurora is expected to return to site to complete cable pull in into OSPs during December. Duration for these works is expected to be approximately 3 weeks (weather dependent).

OEC-1 Wet Storage location			
Object	Easting (m)	Northing (m)	Depth (m)
OEC1 cable end	493509.4	643436.3	46.0(LAT)

#### Table 5: OEC-1 wet storage location



MORAY WEST	Issue Date	27/11/2023
WEEKLY NOTICE OF OPERATIONS	Ref: WNoO 0043	Rev: 00

OEC - Cable installation activities recommended Exclusion Zone

\*Note: these are provided as a reference, they do not fully define the complex shape of the proposed exclusion zone.

The coordinates of the work site boundary are presented in the below table:

	Windfarm site boundary Coordinates			
Site ID	UTM30(N)	UTM30(N)	WGS84	WGS84
	Easting (m)	Northing (m)	Latitude	Longitude
1	515668	6393410	57° 40.960' N	2° 44.235' W
2	516608	6394120	57° 41.339' N	2° 43.286' W
3	515577	6393950	57° 41.250' N	2° 44.324' W
4	516508	6394460	57° 41.524' N	2° 43.385' W
5	513708	6396550	57° 42.657' N	2° 46.197' W
6	514749	6397040	57° 42.916' N	2° 45.147' W
7	513398	6397550	57° 43.197' N	2° 46.505' W
8	514389	6398220	57° 43.556' N	2° 45.505' W
9	507318	6407200	57° 48.403' N	2° 52.612' W
10	508831	6407280	57° 48.448' N	2° 51.084' W
11	506281	6411070	57° 50.491' N	2° 53.652' W
12	507304	6412020	57° 51.002' N	2° 52.616' W
13	504602	6412190	57° 51.097' N	2° 55.348' W
14	505635	6413170	57° 51.620' N	2° 54.302' W
15	501742	6421330	57° 56.023' N	2° 58.236' W
16	503027	6421600	57° 56.167' N	2° 56.933' W
17	500291	6425260	57° 58.142' N	2° 59.704' W
18	501026	6426100	57° 58.592' N	2° 58.959' W
19	502008	6426290	57° 58.695' N	2° 57.963' W
20	498120	6427350	57° 59.266' N	3° 01.908' W
21	498509	6428270	57° 59.765' N	3° 01.513' W
22	496426	6427460	57° 59.323' N	3° 03.626' W
23	496879	6428360	57° 59.809' N	3° 03.168' W
24	493163	6433130	58° 02.379' N	3° 06.948' W
25	494102	6433470	58° 02.564' N	3° 05.994' W
26	501048	6433140	58° 02.387' N	2° 58.935' W
27	502019	6432900	58° 02.257' N	2° 57.948' W
28	492944	6435870	58° 03.853' N	3° 07.175' W
29	493774	6435810	58° 03.824' N	3° 06.331' W
30	503507	6438800	58° 05.437' N	2° 56.431' W

Page **8** of **26** 



MORAY WEST	Issue Date	27/11/2023
WEEKLY NOTICE OF OPERATIONS	Ref: WNoO 0043	Rev: 00

31	504499	6438660	58° 05.363' N	2° 55.422' W
32	503378	6441240	58° 06.751' N	2° 56.560' W
33	504289	6441290	58° 06.779' N	2° 55.632' W

Table 6: OEC corridor boundaries for cable installation works

CLV Nexans Skagerrak
7619458 / 257253000
Nexans Norway / OSM Offshore
LCEK3
+47 23674602
master@nexans-skagerrak.osm.no

 Table 7: Nexans Skagerrak vessel info



Figure 3: Nexans Skagerrak vessel

Vessel Name	CLV Nexans Aurora
MMSI Number	9862059 / 257682000
Operating Company	Nexans Norway / OSM Offshore
Vessel Call Sign	LCEK8
Vessel Phone Number	+47 23 411 094
Vessel Email Address	master@nexans-aurora.osm.no

Table 8: Nexans Aurora vessel info



MORAY WEST	Issue Date	27/11/2023
WEEKLY NOTICE OF OPERATIONS	Ref: WNoO 0043	Rev: 00



Figure 4: Nexans Aurora vessel

#### 2.3 Marine Growth Cleaning Tool Scope (MGCT) – Levoli Ivory

The Levoli Ivory shall mobilise with a pile cleaning spread provided by Claxton. The tool has been constructed at Berth 4 Invergordon. Harly Solutions Ltd are the main contractor who will be running the offshore phase of the job. The scope is to clean the single OSP pile M11. This is the pile for OSP #2, pile E06 related to OSP #1 will not be cleaned. Location of pile as follows:



MORAY WEST	Issue Date	27/11/2023
WEEKLY NOTICE OF OPERATIONS	Ref: WNoO 0043	Rev: 00

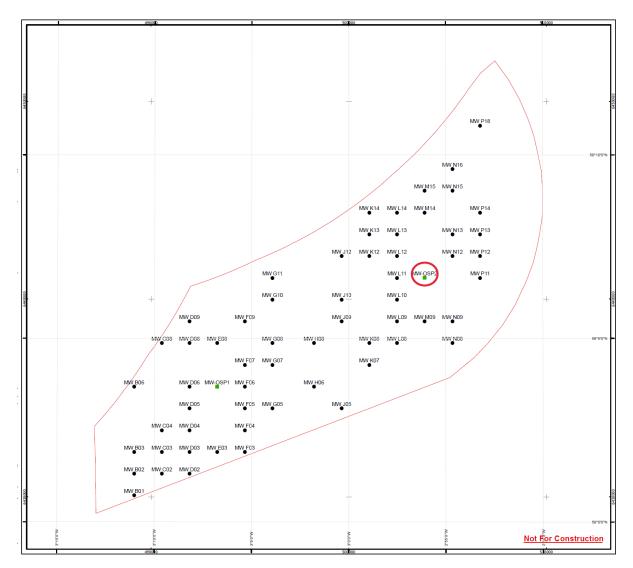


Figure 5 – Monopile Cleaning Location



MORAY WEST	Issue Date	27/11/2023
WEEKLY NOTICE OF OPERATIONS	Ref: WNoO 0043	Rev: 00

Vessel Name	CSV Levoli Ivory
MMSI Number	9703368
Operating Company	Marnavi
Vessel Call Sign	IBKP
Vessel Phone Number	+39 3421 553 198
	Master.ievoliivory.marnavi@gmail.com
Vessel Email Address	ievoliivory.marnvai@gmail.com

Table 9: Levoli Ivory vessel info



Harlyn Solutions Emergency Contacts			
AP1 Name:	Hamish Adamson – Managing Director		
Tel.:	+44 790 466 5071		
Email:	Hamish.adamson@harlynsolutions.com		
AP2 Name:	QHSE Manager		
Tel.:	+44 191 691 8780		
Email:	QHSE@harlynsolutions.com		
AP3 Name:	Matthew Stephenson – Project Engineer		
Tel.:	+44 7534 528 907		
Email:	Matthew.stephenson@harlynsolutions.com		
AP4 Name:	Jack Coulson – Project Engineer		
Tel.:	+44 7494 728 189		
Email:	Jack.coulson@harlynsolutions.com		
AP5 Name:	Kris Tait – Shore Contact		
Tel.:	+44 7961 587 466		
Email:	Kris.tait@harlynsolutions.com		



MORAY WEST	Issue Date	27/11/2023
WEEKLY NOTICE OF OPERATIONS	Ref: WNoO 0043	Rev: 00

#### 2.4 J Tube Cage, Transition Piece & OSP Topsides Installation Activities

The vessel Bokalift 1 shall complete this scope. Scope of works involves installation of 2x J Tube cages (JTC), 2x Transition Pieces (TP) and 2x OSP topsides structures. This week's activity involves loading out of components required for OSP #1 location. Vessel is currently alongside Nigg and will commence loadout activities this week with installation at earliest occurring end of this week weather dependent. Location for OSP #1 works as follows:

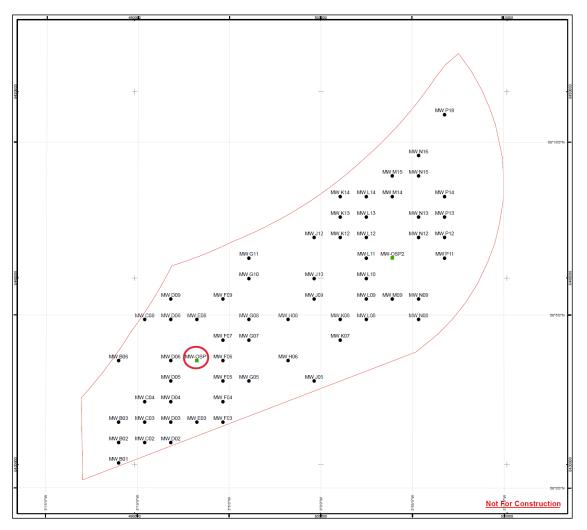


Figure 6 – OSP #1 Works Location



MORAY WEST	Issue Date	27/11/2023
WEEKLY NOTICE OF OPERATIONS	Ref: WNoO 0043	Rev: 00

Boskalis Bokalift 1	Heavy Lift Vessel TP Installation J tube cage Installation OSP Topsides installation	Boskalis	Call Sign: 5BVH4 Captain Office: +47 22408030 Bridge: +47 22408028 Mobile: Fleet Manager: T +31 78 69 69 169 M +31 62 21 42 310 E-mail: bokalift1-captain@boskalis.com bokalift1-bridge@boskalis.com
---------------------	---	----------	---

Table 10 : Bokalift 1 details

#### **3 Completed Works**

**3.1** – All Marine HDD works on HDD1, and HDD2completed 22/03/2023

Leaving behind Inshore Marker buoy in position

Latitude: 57 41.2922N, Longitude: 002 43.8006W




And a Weather Data Buoy in position

Latitude : 57 41.2922N, Longitude: 002 43.8006W



MORAY WEST	Issue Date	27/11/2023
WEEKLY NOTICE OF OPERATIONS	Ref: WNoO 0043	Rev: 00



#### **3.2 Moray West Construction Markers**

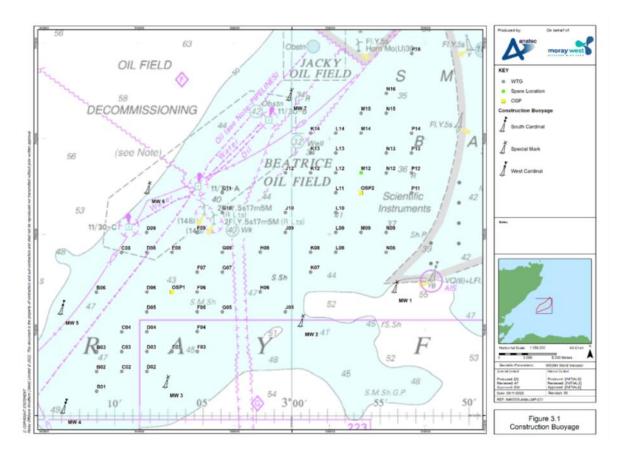
Moray West has completed the deployment of seven construction buoys around the Moray West site. The marker buoys will remain in place until after construction of the Moray West Wind Farm is complete. The co-ordinates for the as-built marker buoys are provided in the table below.

#### Table 11 – Marker Buoy Locations

Buoy ID Location		Location	Light and Top Mark Specification		
Special Mark	MW1	58° 03.681' N 002° 54.231' W	<ul> <li>Pillar shaped with a yellow 'x' shaped topmark</li> <li>FI Y 5s light character</li> </ul>		
Special Mark	MW2	58° 02.667' N 002° 59.024' W	<ul> <li>Pillar shaped with a yellow 'x' shaped topmark</li> <li>FI Y 5s light character</li> </ul>		
Special Mark	MW3	58° 00.841' N 003° 07.174' W	<ul> <li>Pillar shaped with a yellow 'x' shaped topmark</li> <li>FI Y 5s light character</li> </ul>		
South Cardinal	MW4	58° 00.071' N 003° 12.941' W	<ul> <li>Pillar shaped with a south cardinal shaped topmark</li> <li>V Quick (Q) (6) + L FI 10s W light character.</li> </ul>		
West Cardinal	MW5	58° 03.029' N 003° 13.071' W	<ul> <li>Pillar shaped with a west cardinal shaped topmark</li> <li>V Quick (9) 10s W light</li> </ul>		
Special Mark	MW6	58° 06.643' N 003° 08.196' W	<ul> <li>Pillar shaped with a yellow 'x' shaped topmark</li> <li>FLY 5s light character</li> </ul>		
Special Mark	MW7	58° 09.495' N 003° 00.377' W	<ul> <li>Pillar shaped with a yellow 'x' shaped topmark</li> <li>FI Y 5s light character</li> </ul>		



MORAY WEST	Issue Date	27/11/2023
WEEKLY NOTICE OF OPERATIONS	Ref: WNoO 0043	Rev: 00



Layout of demarcation Buoyage (Figure 7)

3.3 OEC PLGR completed by Nexans Skagerrak 20/07/2023.

3.4 Scour protection Completed on all 62 locations by Rockpiper 03/08/2023.

3.5 PAM deployment completed by MV Waterfall 25/08/2023 (see table 1 below)

3.6 UXO Disposal works completed by Glomar Wave 01/09/2023.

3.7 Boulder relocation works completed by Olympic Electra and Glomar Wave 04/09/2023

3.8 IAC PLGR and Pre-lay Survey Operations completed by Seaway Aimery 10/10/2023

3.9 Offshore export cables laid and wet stored OEC-1 and OEC-2 Nexans Skagerrak and Aurora 19/11/2023.



MORAY WEST	Issue Date	27/11/2023
WEEKLY NOTICE OF OPERATIONS	Ref: WNoO 0043	Rev: 00

## Table 1 Deployed moorings PAM ref 3.5

Name	Coordinates	(WGS84 datum)	Characteristics	Windfarm site
372	58° 02.506' N	3° 11.040' W	Subsurface	Moray West
373	58° 03.100' N	3° 09.614' W	Subsurface	Moray West
374	58° 02.400' N	3° 07.170' W	Subsurface	Moray West
375	58° 04.590' N	3° 06.060' W	Subsurface	Moray West
376	58° 05.190' N	3° 04.620' W	Subsurface	Moray West
377	58° 03.696' N	3° 03.921' W	Subsurface	Moray West
378	58° 06.000' N	3° 03.360' W	Subsurface	Moray West
379	58° 05.476' N	3° 01.788' W	Subsurface	Moray West
380	58° 06.068' N	3° 01.788' W	Subsurface	Moray West
381	58° 06.661' N	3° 00.364' W	Subsurface	Moray West
382	58° 06.661' N	2° 58.938' W	Subsurface	Moray West
383	58° 05.476' N	2° 58.939' W	Subsurface	Moray West
384	58° 07.428' N	2° 58.230' W	Subsurface	Moray West
385	58° 09.042' N	2° 57.252' W	Subsurface	Moray West
386	58° 07.254' N	2° 56.084' W	Subsurface	Moray West
387	58° 07.847' N	2° 56.084' W	Subsurface	Moray West
388	58° 10.216' N	2° 56.083' W	Subsurface	Moray West
389	58° 09.474' N	2° 55.716' W	Subsurface	Moray West
390	58° 08.502' N	2° 54.960' W	Subsurface	Moray West
391	58° 07.980' N	2° 53.802' W	Subsurface	Moray West
392	58° 09.786' N	2° 53.418' W	Subsurface	Moray West



MORAY WEST	Issue Date	27/11/2023
WEEKLY NOTICE OF OPERATIONS	Ref: WNoO 0043	Rev: 00

Name	Coordinates (WGS84 datum)		Characteristics	Windfarm site
393	58° 10.218' N	2° 51.888' W	Subsurface	Moray West
49	58° 04.560' N	3° 01.140' W	Subsurface	Moray West
50	58° 06.360' N	2° 57.090' W	Subsurface	Moray West
52	58° 11.100' N	2° 51.300' W	Subsurface	Moray West
159	58° 09.357' N	2° 52.500' W	Subsurface	Moray West
280	58° 01.104' N	3° 09.270' W	Subsurface	Moray West
371	58° 01.920' N	3° 12.540' W	Subsurface	Moray West

#### 4.Upcoming works

- Diving works landfall C-Odyssey Post OEC Installation (Site 5) 24<sup>th</sup> November 2023
- 2. IAC cable installation March 2024
- **3.** Wind Turbine Generator (WTG) Transition Piece Installation -December 2023- June 2024
- 4. WTG Installation April 2024- October 2024

#### 5. Guard Vessels

Kinnaird Marine Limited has been appointed by Moray West to provide guard vessels during the Construction campaign. Apart from times of extreme weather, there will always be at least one guard vessel on station during piling operations. The guard vessel's primary duty is security of the construction site by informing and warning non-construction vessels of the ongoing activities and associated Safety Zones. Mariners are requested to navigate with caution and keep continued watch on VHF Ch. 16, 87 and 73 when navigating the area.



MORAY WEST	Issue Date	27/11/2023
WEEKLY NOTICE OF OPERATIONS	Ref: WNoO 0043	Rev: 00

#### 5.1 Guard Vessel–Ocean Crest

# **GV Ocean Crest**



ТҮРЕ	Guard Vessel	OPERATOR	Kinnaird Marine Services
IMO	9099418	LOA	21m
MMSI NUMBER	235061081	BEAM	6m
CALLSIGN	2АМК5	DRAUGHT	3.2m
FLAG	UK	DATE ON SITE	18/11/2023
CONTACT TEL	01346 518035	LICENCES	Marine licences



MORAY WEST	Issue Date	27/11/2023
WEEKLY NOTICE OF OPERATIONS	Ref: WNoO 0043	Rev: 00

#### **Guard Vessel– Solstice**

# **GV Solstice**



ТҮРЕ	Guard Vessel	OPERATOR	Kinnaird
			Marine
			Services
ІМО	8953033	LOA	21mtr
MMSI	233486000	BEAM	6 mtr
NUMBER			
CALLSIGN	MPFN7	DRAUGHT	3.6 mtr
FLAG	UK	DATE ON SITE	6/11/2023
CONTACT	01346 518035	LICENCES	Windfarm,
TEL			OFTI & OSP
			Marine
			Licences



MORAY WEST	Issue Date	27/11/2023
WEEKLY NOTICE OF OPERATIONS	Ref: WNoO 0043	Rev: 00

Guard Vessel– Ability

# Guard Vessel Ability



ТҮРЕ	Guard Vessel	OPERATOR	Kinnaird Marine Services	
ΙΜΟ	8644785	LOA	23.14m	
MMSI NUMBER	235014666	BEAM	6.63m	
CALLSIGN	MDFW3	DRAUGHT	3.2m	
FLAG	UK	DATE ON SITE	17/09/2023	
CONTACT TEL	01346 518035	LICENCES	Wind Farm, Marine	
			licences	



MORAY WEST	Issue Date	27/11/2023
WEEKLY NOTICE OF OPERATIONS	Ref: WNoO 0043	Rev: 00

**Guard Vessel– Fulmar** 

**Guard Vessel Fulmar** 



ТҮРЕ	Guard Vessel	OPERATOR	Kinnaird Marine Services
ΙΜΟ	841011	LOA	25.91m
MMSI NUMBER	234999055	BEAM	7.35m
CALLSIGN	GDZJ	DRAUGHT	3.9m
FLAG	UK	DATE ON SITE	14/10/2023
CONTACT TEL	01346 518035	LICENCES	Wind Farm, Marine
			licences



MORAY WEST	Issue Date	27/11/2023
WEEKLY NOTICE OF OPERATIONS	Ref: WNoO 0043	Rev: 00

Guard Vessel– Resolution



ТҮРЕ	Guard Vessel	OPERATOR	Kinnaird Marine Services
ΙΜΟ		LOA	18.2m
MMSI NUMBER	23502260	BEAM	6.6m
CALLSIGN	MBCZ5	DRAUGHT	3.7m
FLAG	UK	DATE ON SITE	17/09/2023
CONTACT TEL	01346 518035	LICENCES	Wind Farm, Marine
			licences



MORAY WEST	Issue Date	27/11/2023
WEEKLY NOTICE OF OPERATIONS	Ref: WNoO 0043	Rev: 00

Guard Vessel– Heather Sprig

Pter Ward Deter Ward

ТҮРЕ	Guard Vessel	OPERATOR	Kinnaird Marine Services
ΙΜΟ	8963789	LOA	18.6m
MMSI NUMBER	234091000	BEAM	6.86m
CALLSIGN	MKPJ4	DRAUGHT	2.81m
FLAG	UK	DATE ON SITE	17/09/2023
CONTACT TEL	01346 518035	LICENCES	Wind Farm, Marine
			licences

#### **Guard Vessel Heather Sprig**



MORAY WEST	Issue Date	27/11/2023
WEEKLY NOTICE OF OPERATIONS	Ref: WNoO 0043	Rev: 00

#### 6. General Safety Advice

Please be aware that by virtue of their mode of operation and the equipment deployed, some construction vessels will be Restricted in their Ability to Manoeuvre (RAM) as defined under COLREGs (International Regulations for Preventing Collisions at Sea 1972, Rule 3). Masters of vessels are therefore requested to maintain their vessels and gears at a minimum safe distance from these vessels of 500 metres when it is undertaking its work and showing the appropriate shapes and lights in accordance with COLREGs Rule 27.

In order to not compromise the safety of the project vessels and their crew, and each vessel's ability to undertake its contracted works, fishermen who have static fishing gears deployed within the defined Moray West site(see Figure 1) are requested to provide the coordinates of such deployed gears in DMS and details of whether the surface markers used are visible at all states of visibility to Alex Winrow-Griffin (Brown & May Marine) using the contact information in the Fisheries Liaison section below (Section 58 of the Merchant Shipping Act 1995).

Fishermen who have static gears deployed beyond 12 nm are reminded that static gear must be marked in accordance with Commission Implementing Regulation (EU) No. 404/2011 (https://www.gov.uk/guidance/marking-of-fishing-gear-retrieval-and-notification-of-lost-

gear#marking-of-fishing-gearStatic gears deployed within 12 nm should be marked in accordancewithTheMarkingofCreels(Scotland)Order2020(https://www.legislation.gov.uk/ssi/2020/168/made/data.pdf).

All mariners are requested to give all construction and support vessels a safe passing distance and contact the vessel on VHF CH16 to ascertain what distance is required dependant on their ongoing operation.

Mariners are requested to navigate with caution, to use all means appropriate to aid safe navigation as defined under COLREGs Rule 27, and keep continued watch on VHF Ch. 16, 87 and 73 when navigating the area.

#### Fisheries Liaison

Fisheries liaison associated with the activity will be co-ordinated by Brown and May Marine (Moray West Company Fisheries Liaison Officer). For any non-urgent commercial fishery queries please contact Brown and May Marine or Moray West's Commercial Fisheries Manager. Note that they are only available during standard office hours and may not be able to provide immediate responses. For queries requiring an immediate response please contact either the Moray West Marine Coordinator or an Offshore Fisheries Liaison Officer:

• Moray West Company Fisheries Liaison Officer (CFLO)



MORAY WEST	Issue Date	27/11/2023
WEEKLY NOTICE OF OPERATIONS	Ref: WNoO 0043	Rev: 00

Alex Winrow-Giffin - Brown and May Marine Ltd. Email:<u>alex@brownmay.com</u> Tel: +44 1379 872148 / + 44 7760 160039

 Moray West Commercial Fisheries Manager lain McMyn Email:<u>iain.mcmyn@oceanwinds.com</u> <u>mailto:</u>Tel: +44 7780 191088

# Offshore Fisheries Liaison Officer Currently deployed onboard Glomar Wave – Contact is through MW Offshore Client Rep: <u>clientmoraywest@gmail.com</u> Currently deployed onboard Contact is through MW Offshore Client Rep:

#### **Distribution List**

The distribution of this notice is as per email recipient's header. A central list of recipients is maintained by the Marine Coordinator; if you are not the appropriate recipient of these notices, or do not wish to receive the notices in the future, please contact us at the address included in Section 1 of this notice.

#### <u>Website</u>

The official website of Moray Offshore Windfarm (West) Limited can be found at:

https://www.moraywest.com/current-works/offshore-works

This website will contain all Notices to Mariners (NtMs) published by Moray West during the construction phase of the project, Weekly Notices of Operations and general information about the project.