

MORAY WEST	Issue Date	12/02/2024
WEEKLY NOTICE OF OPERATIONS	Ref: WNoO 0054	Rev: 00

Work Planned for the Period 12th February to 18th February 2024

Construction work for Moray West Offshore Wind Farm commenced on the 6th February 2023.

The key aim of the Weekly Notice of Operations is to give a global view of activities and vessels involved. Questions regarding the operations will be welcome preferably well in advance of each construction activity.

Moray West is developing the Moray West Offshore Wind Farm in the Moray Firth. The Moray West Site covers an area of approximately 225 km² on the Smith Bank in the Outer Moray Firth approximately 22 km from the Caithness coastline. The development will consist of 60 offshore wind turbines (WTGs) (with a total capacity of approximately 882 MW) and two Offshore Substation Platforms (OSPs) with associated subsea WTG inter-array cables and an OSP interconnector cable. The generated power will be transmitted to the grid via two subsea export cable circuits that will come ashore at Sandend Bay, which is located on the Aberdeenshire coast at Broad Craig near Sandend Bay, approximately 65 km south of the Moray West Site. There are two underground cable circuits currently under construction from the landfall at Broad Craig to Whitehillock near Keith in Moray where the Moray West onshore substation is under construction. There are also further underground cables being installed between Whitehillock substation and the existing Scottish Hydro Electric Transmission Blackhillock substation. The Moray West offshore development boundary is shown in black on Figure 1 below. Details of location of work activities within this area will be provided as work progresses.



MORAY WEST	Issue Date	12/02/2024
WEEKLY NOTICE OF OPERATIONS	Ref: WNoO 0054	Rev: 00

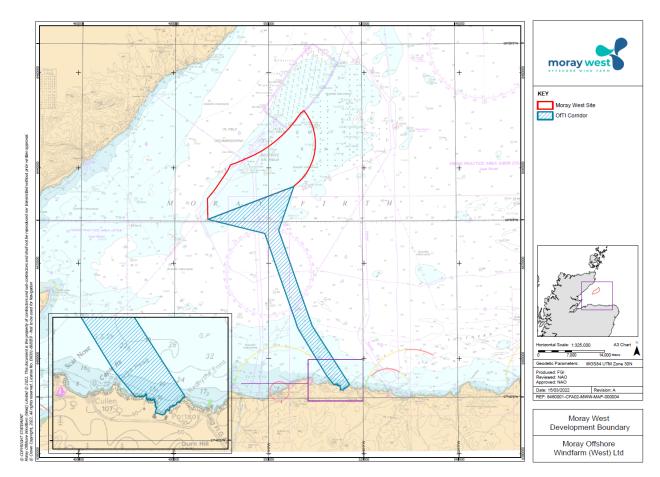


Figure 1 - Moray West Offshore Development Boundary

It is currently anticipated that weather permitting offshore construction works will be carried out yearround and on a continuous basis (i.e., 24 hours working, seven days a week) unless notified otherwise.

Moray West Marine Coordination Centre in Fraserburgh is manned 24 hours, 7 days per week.



MORAY WEST	Issue Date	12/02/2024
WEEKLY NOTICE OF OPERATIONS	Ref: WNoO 0054	Rev: 00

1. Contact Details for Marine Coordination

The following contact can provide more information if required. Please note that specific queries can also be addressed to the relevant vessel or shore-based representative.

Duty MC (24/7)	+44 (0) 7774663504	
Emergency Contact (24/7)	+44 (0) 8001488832	
Marine Coordinator Email	MCC@moraywest.com	
Address	Shore Street, Fraserburgh, AB43 9BR	

Table 1: Contact details Marine Coordination

2. Ongoing Works

2.1 Monopile Installation Activities (Bokalift 2)

Scope of works involves installation of Monopiles. This week's activity involves completion of monopiles F07, E08, and N15. Installation locations per attached sketch Fig 2:



MORAY WEST	Issue Date	12/02/2024
WEEKLY NOTICE OF OPERATIONS	Ref: WNoO 0054	Rev: 00

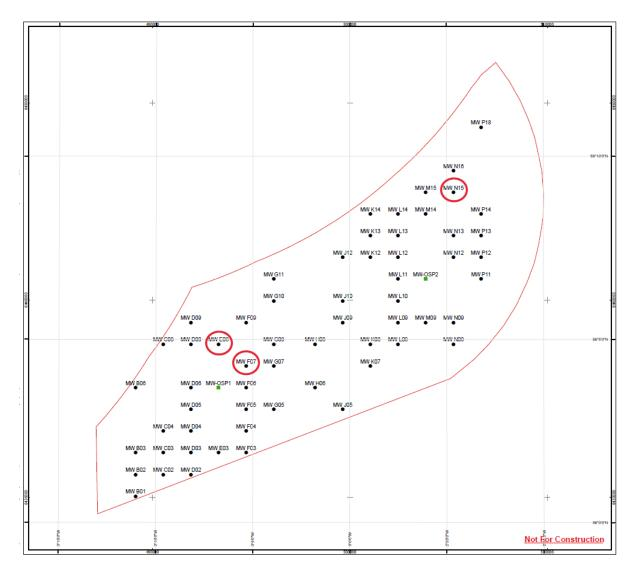


Figure 2 – Monopile Installation (Bokalift 2) w/c 12/02/24

Monopiles will be installed through pre-installed scour pads and driven to depth using impact hammer. Following successful installation of Monopiles, a temporary navigation light structure will be installed on the top of each monopile. Vessel being utilised is Bokalift 2 details as follows:



MORAY WEST	Issue Date	12/02/2024
WEEKLY NOTICE OF OPERATIONS	Ref: WNoO 0054	Rev: 00

ffice: +31 78808 0347 1 78808 0325
1 78808 0325
381 677 116 872
ager:
59 69 169
21 42 310
pridge@boskalis.com
-ł

Table 2: Bokalift 2 details

2.2 Monopile Installation Activities (Orion)

Scope of works involves installation of Monopiles. This week's activity involves mobilisation of Orion in Invergordon and loadout and installation of monopiles D09, G11, D06, D04, D08 and B06. Installation locations per attached sketch Fig 3:



MORAY WEST	Issue Date	12/02/2024
WEEKLY NOTICE OF OPERATIONS	Ref: WNoO 0054	Rev: 00

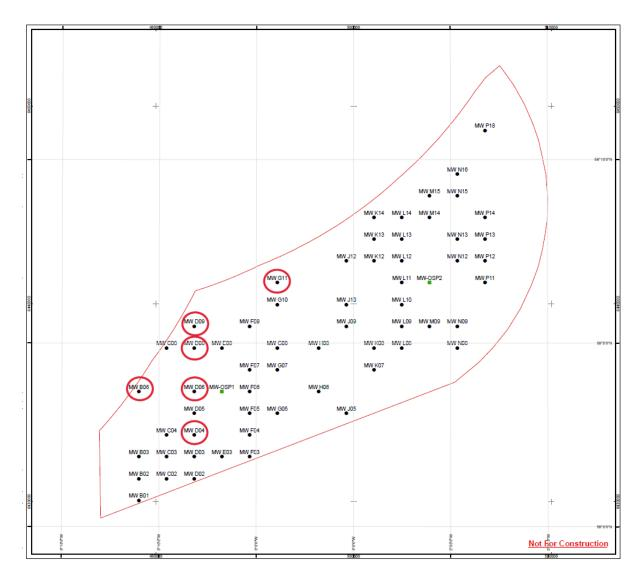


Figure 3 – Monopile Installation (Orion) w/c 12/02/24



MORAY WEST	Issue Date	12/02/2024
WEEKLY NOTICE OF OPERATIONS	Ref: WNoO 0054	Rev: 00



Table 3 : DEME Orion details

Installation Sta	atus: <mark>Green</mark> – Complete	<mark>Light Blue</mark> – Ongoing	<mark>Red</mark> – Not Installed
Asset ID	Monopile Installed	TP Installed	WTG/Topside Installed
MW-B01			
MW-B02			
MW-B03			
MW-B06			
MW–C02			
MW–C03			
MW–C04			
MW-C08			
MW-D02			
MW-D03			
MW-D04			
MW-D05	12/01/2024		
MW-D06			
MW-D08			
MW-D09			
MW-E03			
MW-E06 (OSP1)	17/11/2023	15/12/2023	18/12/2023



MORAY WEST	Issue Date	12/02/2024
WEEKLY NOTICE OF OPERATIONS	Ref: WNoO 0054	Rev: 00

Installation Status	: <mark>Green</mark> – Complete	<mark>Light Blue</mark> – Ongoing	<mark>Red</mark> – Not Installed
Asset ID	Monopile Installed	TP Installed	WTG/Topside Installed
MW-E08			
MW-F03			
MW-F04			
MW-F05			
MW-F06			
MW-F07			
MW-F09			
MW-G05			
MW-G07	02/12/2023		
MW-G08			
MW-G10			
MW-G11			
MW-H06			
MW-H08			
MW-J05			
MW-J09			
MW-J10			
MW-J12			
MW-K07			
MW-K08			
MW-K12			
MW-K13			
MW-K14	18/11/2023		
MW-L08	16/11/2023		
MW-L09			
MW-L10			
MW-L11	09/11/2023		
MW-L12	10/11/2023		
MW-L13	17/10/2023		
MW-L14	01/12/2023		
MW-M09			
MW-M11 (OSP2)	01/11/2023	07/01/2024	10/01/2024
MW-M14			
MW-M15	16/10/2023		
MW-N08	19/12/2023		
MW-N09	09/11/2023		



MORAY WEST	Issue Date	12/02/2024
WEEKLY NOTICE OF OPERATIONS	Ref: WNoO 0054	Rev: 00

Installation Sta	atus: <mark>Green</mark> – Complete	<mark>Light Blue</mark> – Ongoing	Red – Not Installed
Asset ID	Monopile Installed	TP Installed	WTG/Topside Installed
MW-N12	30/11/2023		
MW-N13	14/10/2023		
MW-N15			
MW-N16	23/10/2023		
MW-P11	05/12/2023		
MW-P12	08/02/204		
MW-P13	26/11/2023		
MW-P14	06/12/2023		
MW-P18	07/02/2024		

Table 4: Installation Status

2.3 Transition Piece Installation Activities (Apollo)

Scope of works involves installation of Transition Pieces. This week's activity involves mobilisation of Apollo to Nigg (approx. 16/02/24) and loadout and installation of Transition Pieces P14, N12, N16 and P13. Installation locations per attached sketch Fig 4:



MORAY WEST	Issue Date	12/02/2024
WEEKLY NOTICE OF OPERATIONS	Ref: WNoO 0054	Rev: 00

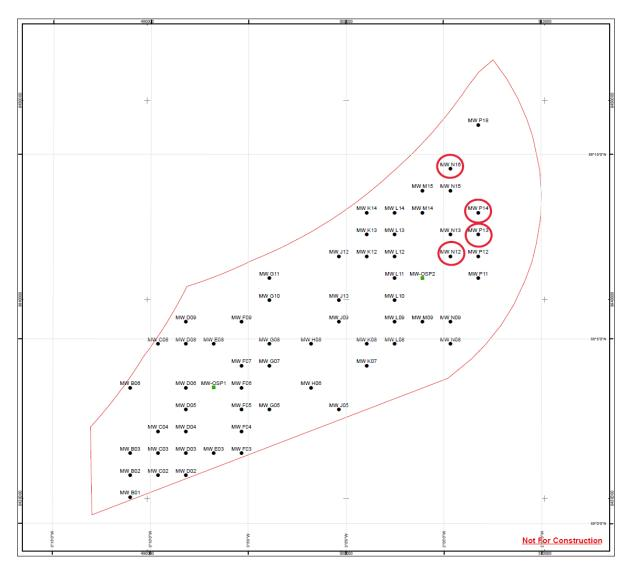


Figure 4 – Transition Piece Installation (Apollo) w/c 12/02/24



MORAY WEST	Issue Date	12/02/2024
WEEKLY NOTICE OF OPERATIONS	Ref: WNoO 0054	Rev: 00



Table 5: DEME Apollo details

2.4 Offshore Substation Installation Works

Seajacks Leviathan will be used as an accommodation vessel for the Offshore Substation Installation commissioning works. Seajacks Leviathan is a self-elevating jack-up vessel which will be situated at either OSP 1 or OSP 2 as works dictate. Seajacks Leviathan will be supporting these works till the end of March/April 2024 depending on workscope.

Vessel Name	Seajacks Leviathan
MMSI Number	370262000
Operating Company	Cadeler
Vessel Call Sign	3ESC6
Vessel Mobile Phone Number	Captain Office: +44 7917 157 365 Bridge: + 44 7917 157 365
Vessel Email Address	Master.Leviathan@cadeler.com

Table 6: Seajacks Leviathan details



MORAY WEST	Issue Date	12/02/2024
WEEKLY NOTICE OF OPERATIONS	Ref: WNoO 0054	Rev: 00



Figure 5 - Seajacks Leviathan vessel

2.5 Offshore Export Cable Installation Works – Nexans Aurora & Helix Horizon Enabler Vessels

Works will resume on site this week for offshore export cables with the arrival of CLV Nexans Aurora vessel to pick up OEC-1 and OEC-2 OSP wet stored cable ends and complete cable pull ins in to OSPs from circa 8th February 2024.



MORAY WEST	Issue Date	12/02/2024
WEEKLY NOTICE OF OPERATIONS	Ref: WNoO 0054	Rev: 00

Vessel Name	CLV Nexans Aurora
MMSI Number	9862059 / 257682000
Operating Company	Nexans Norway / OSM Offshore
Vessel Call Sign	LCEK8
Vessel Phone Number	+47 23 411 094
	Master Nexans Aurora -
Vessel Email Address	Master@nexans-aurora.osm.no

 Table 7: Nexans Aurora vessel details



Figure 6 - Nexans Aurora vessel

Helix Horizon Enabler vessel will be on site from circa 11th February 2024 to complete remaining trenching over OEC-1 and OEC-2 and second passes to bury and protect both offshore export cables. CPS (Cable Protection System) stabilisation will also be completed from Helix Horizon Enabler vessel immediately after completion of each OSP offshore export cable pull in campaign.



MORAY WEST	Issue Date	12/02/2024
WEEKLY NOTICE OF OPERATIONS	Ref: WNoO 0054	Rev: 00

Vessel Name	Horizon Enabler		
MMSI Number	314627000		
Operating Company	Helix Robotics Solutions		
Vessel Call Sign	8PBK2		
	Horizon Enabler Bridge + 44 1224 335915		
	Horizon Enabler OM + 44 1224 335 916		
Vessel Phone Number	Horizon Enabler Captain + 1 709 7709889		
	Captain Enabler		
	captain.enabler@horizonmaritime.com		
	bridge.enabler@horizonmaritime.com		
Vessel Email Address	Horizon Enabler Offshore Manager <u>he1offman@helixesg.com</u>		

Table 8: Helix Horizon Enabler vessel details



Figure 7 - Helix Horizon Enabler vessel



MORAY WEST	Issue Date	12/02/2024
WEEKLY NOTICE OF OPERATIONS	Ref: WNoO 0054	Rev: 00

2.6 Mattress Installation Works – Normand Subsea Vessel

Normand Subsea will be on site circa 12th February carrying out Mattress Installation works and ROV survey operations at Inter Array cable crossings of 3rd party assets. Scope of work includes a preinstallation Survey from WROV (Working Remote Operated Vehicle) to confirm the as found condition of the work area, and to identify the location of the 3rd party asset. Following this vessel crane will all lower mattresses into position. WROV will then confirm as bult location of mattresses. This process will be repeated at all remaining crossing locations. Works are expected to take 7 days to complete.

3 rd Party Product	Design Route	Easting (mE)	Northing (mE)	Latitude	Longitude	Buried / Exposed	Status
Repsol PL16X	D05 – B06	490 182.43	6 435 162.04	58° 3.471' N	3° 9.982' W	Buried	Decommissioned
Repsol PL1838	D05 – B06	490 143.23	6 435 177.77	58° 3.479' N	3° 10.022' W	Buried	Decommissioned
Repsol PL16B	E08 – D08	492 144.34	6 437 613.80	58° 4.794' N	3° 7.992' W	Buried	Decommissioned
Beatrice Offshore Wind Farm Export Cable 1 North	OSP1 – OSP2	497 194.60	6 435 525.56	58° 3.672' N	3° 2.853' W	Buried	Live
Beatrice Offshore Wind Farm Export Cable 1 South	G05 – H06	497 249.46	6 434 329.69	58° 3.028' N	3° 2.796' W	Buried	Live
Beatrice Offshore Wind Farm Export Cable 2 North	OSP1 – OSP2	496 979.40	6 435 516.71	58° 3.668' N	3° 3.071' W	Buried	Live
Beatrice Offshore Wind Farm Export Cable 2 South	G05 – H06	497 028.30	6 434 318.72	58° 3.022' N	3° 3.021' W	Buried	Live

Table 9: Coordinates of proposed crossing locations



MORAY WEST	Issue Date	12/02/2024
WEEKLY NOTICE OF OPERATIONS	Ref: WNoO 0054	Rev: 00

Vessel Name	Normand Subsea
MMSI Number	258377000
Operating Company	Subsea 7
Vessel Call Sign	LAW17
Vessel Phone Number	+47 5285 9653 (Bridge)
Vessel Email Address	NormandSubsea.OM@Subsea7.com

 Table 10 : Normand Subsea Vessel Details



Figure 8 – Normand Subsea vessel



MORAY WEST	Issue Date	12/02/2024
WEEKLY NOTICE OF OPERATIONS	Ref: WNoO 0054	Rev: 00

3. Completed Works

3.1 All Marine HDD works on HDD1, and HDD2completed 22/03/2023 and marker buoy removed December 2023.

Weather Data Buoy in position.

Latitude : 57 41.5409N, Longitude : 002 43.7323W



Figure 9 - Nearshore weather buoy

3.2 Moray West Construction Markers

Moray West has completed the deployment of seven construction buoys around the Moray West site. The marker buoys will remain in place until after construction of the Moray West Wind Farm is complete. The co-ordinates for the as-built marker buoys are provided in the table below.

Table 11 – Marker Buoy Locations and Speci
--

Construction Buoyage Positions and Specifications					
Buoy ID Location				Light and Top Mark Specification	
Special Mark	MW1	58° 03' 410″ N	002° 54' 140″ W	 Pillar shaped with a yellow 'x' shaped topmark Exhibiting a Fl Y 5s light character 	
Special Mark	MW2	58° 02' 400″ N	002° 59' 010″ W	Pillar shaped with a yellow 'x' shaped topmark	



MORAY WEST	Issue Date	12/02/2024
WEEKLY NOTICE OF OPERATIONS	Ref: WNoO 0054	Rev: 00

Construction Buoyage Positions and Specifications					
Buoy	ID Locatio		ation	Light and Top Mark Specification	
				• Exhibiting a FI Y 5s light character	
Special Mark	MW3	58° 00' 500″ N	003° 07' 100" W	 Pillar shaped with a yellow 'x' shaped topmark Exhibiting a FI Y 5s light character 	
South Cardinal	MW4	58° 00' 040″ N	003° 12' 560″ W	 Pillar shaped with a south cardinal shaped topmark Exhibiting a V Quick (Q) (6) + L Fl 10s W light character. 	
West Cardinal	MW5	58° 03' 020″ N	003° 13' 040″ W	 Pillar shaped with a west cardinal shaped topmark Q (9) 15s or V Quick (9) 10s W light 	
Special Mark	MW6	58° 06' 380″ N	003° 08' 120″ W	 Pillar shaped with a yellow 'x' shaped topmark Exhibiting a FI Y 5s light character 	
Special Mark	MW7	58° 09' 300″ N	003° 00' 230″ W	 Pillar shaped with a yellow 'x' shaped topmark Exhibiting a Fl Y 5s light character 	



MORAY WEST	Issue Date	12/02/2024
WEEKLY NOTICE OF OPERATIONS	Ref: WNoO 0054	Rev: 00

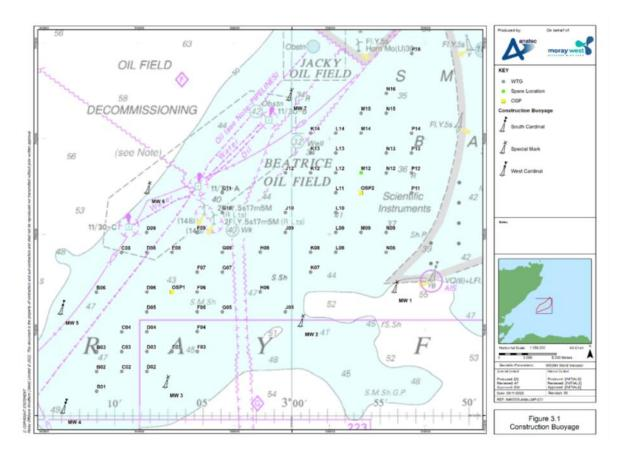


Figure 10 - Layout of demarcation Buoyage

- 3.3 OEC PLGR completed by Nexans Skagerrak 20/07/2023.
- 3.4 Scour protection Completed on all 62 locations by Rockpiper 03/08/2023.
- 3.5 PAM deployment completed by MV Waterfall 25/08/2023 (see table 12 below)
- 3.6 UXO Disposal works completed by Glomar Wave 01/09/2023.
- 3.7 Boulder relocation works completed by Olympic Electra and Glomar Wave 04/09/2023.
- 3.8 IAC PLGR and Pre-lay Survey Operations completed by Seaway Aimery 10/10/2023.

3.9 Offshore export cables laid and wet stored OEC-1 and OEC-2 Nexans Skagerrak and Aurora 19/11/2023. First pass trenched completed also over OEC-1 and OEC-2.



MORAY WEST	Issue Date	12/02/2024
WEEKLY NOTICE OF OPERATIONS	Ref: WNoO 0054	Rev: 00

Below is the information about the wet storage location for OEC-1 and OEC-2 cables ends near OSP sites.

OEC-2 Wet Storage location					
Object Easting (m) Northing (m) WGS 84 WGS 84 Depth (m) Latitude Longitude					Depth (m)
OEC2 cable end	503695	6441017	58° 06.600' N	2° 56.200' W	39.6(LAT)

Table 12: OEC-2 wet storage location

OEC-1 Wet Storage location					
Object	Object Easting (m) Northing (m) WGS 84 WGS 84 Depth (m)				
Latitude Longitude					
OEC1 cable end	493151.82	6435511,37	58° 03.650' N	3° 06.950' W	46.0(LAT)

Table 13: OEC-1 wet storage location

The coordinates of the OEC Installation works boundary are presented in the below table:

OEC Installation Works boundary Coordinates					
Site ID	UTM30(N) Easting (m)	UTM30(N) Northing (m)	WGS84 Latitude	WGS84 Longitude	
1	515668	6393410	57° 40.960' N	2° 44.235' W	
2	516608	6394120	57° 41.339' N	2° 43.286' W	
3	515577	6393950	57° 41.250' N	2° 44.324' W	
4	516508	6394460	57° 41.524' N	2° 43.385' W	
5	513708	6396550	57° 42.657' N	2° 46.197' W	
6	514749	6397040	57° 42.916' N	2° 45.147' W	
7	513398	6397550	57° 43.197' N	2° 46.505' W	
8	514389	6398220	57° 43.556' N	2° 45.505' W	
9	507318	6407200	57° 48.403' N	2° 52.612' W	
10	508831	6407280	57° 48.448' N	2° 51.084' W	
11	506281	6411070	57° 50.491' N	2° 53.652' W	
12	507304	6412020	57° 51.002' N	2° 52.616' W	
13	504602	6412190	57° 51.097' N	2° 55.348' W	
14	505635	6413170	57° 51.620' N	2° 54.302' W	
15	501742	6421330	57° 56.023' N	2° 58.236' W	



MORAY WEST		Issue Date	Issue Date	
WEEKLY NOTICE OF OPERATIONS		Ref: WNoO 0054		Rev: 00
				·
16	503027	6421600	57° 56.167' N	2° 56.933' W
17	500291	6425260	57° 58.142' N	2° 59.704' W
18	501026	6426100	57° 58.592' N	2° 58.959' W
19	502008	6426290	57° 58.695' N	2° 57.963' W
20	498120	6427350	57° 59.266' N	3° 01.908' W
21	498509	6428270	57° 59.765' N	3° 01.513' W
22	496426	6427460	57° 59.323' N	3° 03.626' W
23	496879	6428360	57° 59.809' N	3° 03.168' W
24	493163	6433130	58° 02.379' N	3° 06.948' W
25	494102	6433470	58° 02.564' N	3° 05.994' W
26	501048	6433140	58° 02.387' N	2° 58.935' W
27	502019	6432900	58° 02.257' N	2° 57.948' W
28	492944	6435870	58° 03.853' N	3° 07.175' W
29	493774	6435810	58° 03.824' N	3° 06.331' W
30	503507	6438800	58° 05.437' N	2° 56.431' W
31	504499	6438660	58° 05.363' N	2° 55.422' W
32	503378	6441240	58° 06.751' N	2° 56.560' W
33	504289	6441290	58° 06.779' N	2° 55.632' W

Table 14: OEC corridor boundaries for cable installation works

3.10 Removal of marker buoy at landfall, HDD Bell mouths, concrete mattresses and rock bags at HDD exit points nearshore.

3.11 Installation of OSP 1 J Tube Cage, TP and Topside on 18/12/2023

3.12 Installation of OSP 2 J Tube Cage, TP and Topside on 10/01/2024



MORAY WEST	Issue Date	12/02/2024
WEEKLY NOTICE OF OPERATIONS	Ref: WNoO 0054	Rev: 00

Table 15: Deployed moorings PAM

	PAM Deployment Locations				
Name	Coordinates (V	/GS84 datum)	Characteristics	Windfarm site	
48	58° 04.022' N	3° 07.497' W	Subsurface	Moray West	
49	58° 04.560' N	3° 01.140' W	Subsurface	Moray West	
50	58° 06.360' N	2° 57.090' W	Subsurface	Moray West	
52	58° 11.100' N	2° 51.300' W	Subsurface	Moray West	
159	58° 09.357' N	2° 52.500' W	Subsurface	Moray West	
280	58° 01.104' N	3° 09.270' W	Subsurface	Moray West	
371	58° 01.920' N	3° 12.540' W	Subsurface	Moray West	
372	58° 02.506' N	3° 11.040' W	Subsurface	Moray West	
373	58° 03.100' N	3° 09.614' W	Subsurface	Moray West	
374	58° 02.400' N	3° 07.170' W	Subsurface	Moray West	
375	58° 04.590' N	3° 06.060' W	Subsurface	Moray West	
376	58° 05.190' N	3° 04.620' W	Subsurface	Moray West	
377	58° 03.696' N	3° 03.921' W	Subsurface	Moray West	
378	58° 06.000' N	3° 03.360' W	Subsurface	Moray West	
379	58° 05.476' N	3° 01.788' W	Subsurface	Moray West	
380	58° 06.068' N	3° 01.788' W	Subsurface	Moray West	
381	58° 06.661' N	3° 00.364' W	Subsurface	Moray West	
382	58° 06.661' N	2° 58.938' W	Subsurface	Moray West	
383	58° 05.476' N	2° 58.939' W	Subsurface	Moray West	
384	58° 07.428' N	2° 58.230' W	Subsurface	Moray West	
385	58° 09.042' N	2° 57.252' W	Subsurface	Moray West	
386	58° 07.254' N	2° 56.084' W	Subsurface	Moray West	
387	58° 07.847' N	2° 56.084' W	Subsurface	Moray West	
388	58° 10.216' N	2° 56.083' W	Subsurface	Moray West	
389	58° 09.474' N	2° 55.716' W	Subsurface	Moray West	
390	58° 08.502' N	2° 54.960' W	Subsurface	Moray West	
391	58° 07.980' N	2° 53.802' W	Subsurface	Moray West	
392	58° 09.786' N	2° 53.418' W	Subsurface	Moray West	
393	58° 10.218' N	2° 51.888' W	Subsurface	Moray West	



MORAY WEST	Issue Date	12/02/2024
WEEKLY NOTICE OF OPERATIONS	Ref: WNoO 0054	Rev: 00

4. Upcoming works

- OEC OSP pull in and terminations works February 2024
- OEC trenching second pass February 2024
- OEC remedial protection campaign (rock dumping) February 2024
- IAC cable installation March 2024
- Wind Turbine Generator (WTG) Transition Piece Installation February 2024- July 2024
- WTG Installation April 2024- October 2024

5. Guard Vessels

Kinnaird Marine Limited has been appointed by Moray West to provide guard vessels during the Construction campaign. Apart from times of extreme weather, there will always be at least one guard vessel on station during piling operations. The guard vessel's primary duty is security of the construction site by informing and warning non-construction vessels of the ongoing activities and associated Safety Zones. Mariners are requested to navigate with caution and keep continued watch on VHF Ch. 16, 87 and 73 when navigating the area.



MORAY WEST	Issue Date	12/02/2024
WEEKLY NOTICE OF OPERATIONS	Ref: WNoO 0054	Rev: 00

5.1 Guard Vessel – Ocean Crest

GV Ocean Crest



ТҮРЕ	Guard Vessel	OPERATOR	Kinnaird Marine Services
IMO	9099418	LOA	21m
MMSI NUMBER	235061081	BEAM	6m
CALLSIGN	2AMK5	DRAUGHT	3.2m
FLAG	UK	DATE ON SITE	18/11/2023
CONTACT TEL	01346 518035	LICENCES	Marine licences



MORAY WEST	Issue Date	12/02/2024
WEEKLY NOTICE OF OPERATIONS	Ref: WNoO 0054	Rev: 00

5.2 Guard Vessel – Solstice

GV Solstice



ТҮРЕ	Guard Vessel	OPERATOR	Kinnaird Marine Services
IMO	8953033	LOA	21m
MMSI NUMBER	233486000	BEAM	6 m
CALLSIGN	MPFN7	DRAUGHT	3.6 m
FLAG	UK	DATE ON SITE	6/11/2023
CONTACT TEL	01346 518035	LICENCES	Windfarm, OFTI & OSP Marine Licences



MORAY WEST	Issue Date	12/02/2024
WEEKLY NOTICE OF OPERATIONS	Ref: WNoO 0054	Rev: 00

5.3 Guard Vessel – Ability

GV Ability



ТҮРЕ	Guard Vessel	OPERATOR	Kinnaird Marine Services
ІМО	8644785	LOA	23.14m
MMSI NUMBER	235014666	BEAM	6.63m
CALLSIGN	MDFW3	DRAUGHT	3.2m
FLAG	UK	DATE ON SITE	17/09/2023
CONTACT TEL	01346 518035	LICENCES	Wind Farm, Marine
			licences



MORAY WEST	Issue Date	12/02/2024
WEEKLY NOTICE OF OPERATIONS	Ref: WNoO 0054	Rev: 00

5.4 Guard Vessel – Fulmar

GV Fulmar



ТҮРЕ	Guard Vessel	OPERATOR	Kinnaird Marine Services
ІМО	841011	LOA	25.91m
MMSI NUMBER	234999055	BEAM	7.35m
CALLSIGN	GDZJ	DRAUGHT	3.9m
FLAG	UK	DATE ON SITE	14/10/2023
CONTACT TEL	01346 518035	LICENCES	Wind Farm, Marine
			licences



MORAY WEST	Issue Date	12/02/2024
WEEKLY NOTICE OF OPERATIONS	Ref: WNoO 0054	Rev: 00

5.5 Guard Vessel – Resolution

GV Resolution



ТҮРЕ	Guard Vessel	OPERATOR	Kinnaird Marine Services
IMO		LOA	18.2m
MMSI NUMBER	23502260	BEAM	6.6m
CALLSIGN	MBCZ5	DRAUGHT	3.7m
FLAG	UK	DATE ON SITE	17/09/2023
CONTACT TEL	01346 518035	LICENCES	Wind Farm, Marine
			licences



MORAY WEST	Issue Date	12/02/2024
WEEKLY NOTICE OF OPERATIONS	Ref: WNoO 0054	Rev: 00

5.6 Guard Vessel – Bountiful

GV Bountiful



ТҮРЕ	Guard Vessel	OPERATOR	Kinnaird Marine Services
ΙΜΟ	8699871	LOA	22m
MMSI NUMBER	232004846	BEAM	7m
CALLSIGN	MJLF4	DRAUGHT	3.6m
FLAG	UK	DATE ON SITE	17/09/2023
CONTACT TEL	01346 518035	LICENCES	Wind Farm, Marine
			licences



MORAY WEST	Issue Date	12/02/2024
WEEKLY NOTICE OF OPERATIONS	Ref: WNoO 0054	Rev: 00

6. <u>Crew Transfer Vessels/Offshore Support</u>

Please be advised that Moray West Offshore Windfarm will be utilising CTVs (Crew Transfer Vessels) to support offshore works on the Offshore Substations. The CTVs will be transiting daily from Buckie.

6.1 Crew Transfer Vessel – Farra Roisin



Vessel Name	Farra Roisin
MMSI Number	232049709
Operating Company	Farra Marine
Vessel Call Sign	MODU3
Vessel Mobile Phone Number	+44(0)7394660054
Vessel Email Address	roisin@farramarine.com



MORAY WEST	Issue Date	12/02/2024
WEEKLY NOTICE OF OPERATIONS	Ref: WNoO 0054	Rev: 00

6.2 Crew Transfer Vessel - Windcat 17



Vessel Name	Windcat 17
MMSI Number	235070402
Operating Company	Windcat Workboats
Vessel Call Sign	2BYD5
Vessel Mobile Phone Number	+44 7825135740
Vessel Email Address	Windcat17@windcatworkboats.com



MORAY WEST	Issue Date	12/02/2024
WEEKLY NOTICE OF OPERATIONS	Ref: WNoO 0054	Rev: 00

6.3 Crew Transfer Vessel – Windcat 45



Vessel Name	Windcat 45
MMSI Number	232024430
Operating Company	Windcat Workboats
Vessel Call Sign	MCGP8
Vessel Mobile Phone Number	+44 7825021035
Vessel Email Address	Windcat45@windcatworkboats.com



MORAY WEST	Issue Date	12/02/2024
WEEKLY NOTICE OF OPERATIONS	Ref: WNoO 0054	Rev: 00

7. <u>General Safety Advice</u>

Please be aware that by virtue of their mode of operation and the equipment deployed, some construction vessels will be Restricted in their Ability to Manoeuvre (RAM) as defined under COLREGs (International Regulations for Preventing Collisions at Sea 1972, Rule 3). Masters of vessels are therefore requested to maintain their vessels and gears at a minimum safe distance from these vessels of 500 metres when it is undertaking its work and showing the appropriate shapes and lights in accordance with COLREGs Rule 27.

In order to not compromise the safety of the project vessels and their crew, and each vessel's ability to undertake its contracted works, fishermen who have static fishing gears deployed within the defined Moray West site(see Figure 1) are requested to provide the coordinates of such deployed gears in DMS and details of whether the surface markers used are visible at all states of visibility to Alex Winrow-Griffin (Brown & May Marine) using the contact information in the Fisheries Liaison section below (Section 58 of the Merchant Shipping Act 1995).

Fishermen who have static gears deployed beyond 12 nm are reminded that static gear must be marked in accordance with Commission Implementing Regulation (EU) No. 404/2011 (https://www.gov.uk/guidance/marking-of-fishing-gear-retrieval-and-notification-of-lost-

gear#marking-of-fishing-gearStatic gears deployed within 12 nm should be marked in accordancewithTheMarkingofCreels(Scotland)Order2020(https://www.legislation.gov.uk/ssi/2020/168/made/data.pdf).

All mariners are requested to give all construction and support vessels a safe passing distance and contact the vessel on VHF CH16 to ascertain what distance is required dependant on their ongoing operation.

Mariners are requested to navigate with caution, to use all means appropriate to aid safe navigation as defined under COLREGs Rule 27, and keep continued watch on VHF Ch. 16, 87 and 73 when navigating the area.



MORAY WEST	Issue Date	12/02/2024
WEEKLY NOTICE OF OPERATIONS	Ref: WNoO 0054	Rev: 00

8. Fisheries Liaison

Fisheries liaison associated with the activity will be co-ordinated by Brown and May Marine (Moray West Company Fisheries Liaison Officer). For any non-urgent commercial fishery queries please contact Brown and May Marine or Moray West's Commercial Fisheries Manager. Note that they are only available during standard office hours and may not be able to provide immediate responses. For queries requiring an immediate response please contact either the Moray West Marine Coordinator or an Offshore Fisheries Liaison Officer:

• Moray West Company Fisheries Liaison Officer (CFLO)

Alex Winrow-Giffin - Brown and May Marine Ltd. Email:<u>alex@brownmay.com</u> Tel: +44 1379 872148 / + 44 7760 160039

• Moray West Commercial Fisheries Manager

lain McMyn
Email :
Tel: +44 7780 191088

• Offshore Fisheries Liaison Officer

Currently deployed onboard Guard Vessels

9. Distribution List

The distribution of this notice is as per email recipient's header. A central list of recipients is maintained by the Marine Coordinator; if you are not the appropriate recipient of these notices, or do not wish to receive the notices in the future, please contact us at the address included in Section 1 of this notice.

10. Moray West Website

The official website of Moray Offshore Windfarm (West) Limited can be found at:

https://www.moraywest.com/current-works/offshore-works

This website will contain all Notices to Mariners (NtMs) published by Moray West during the construction phase of the project, Weekly Notices of Operations and general information about the project.